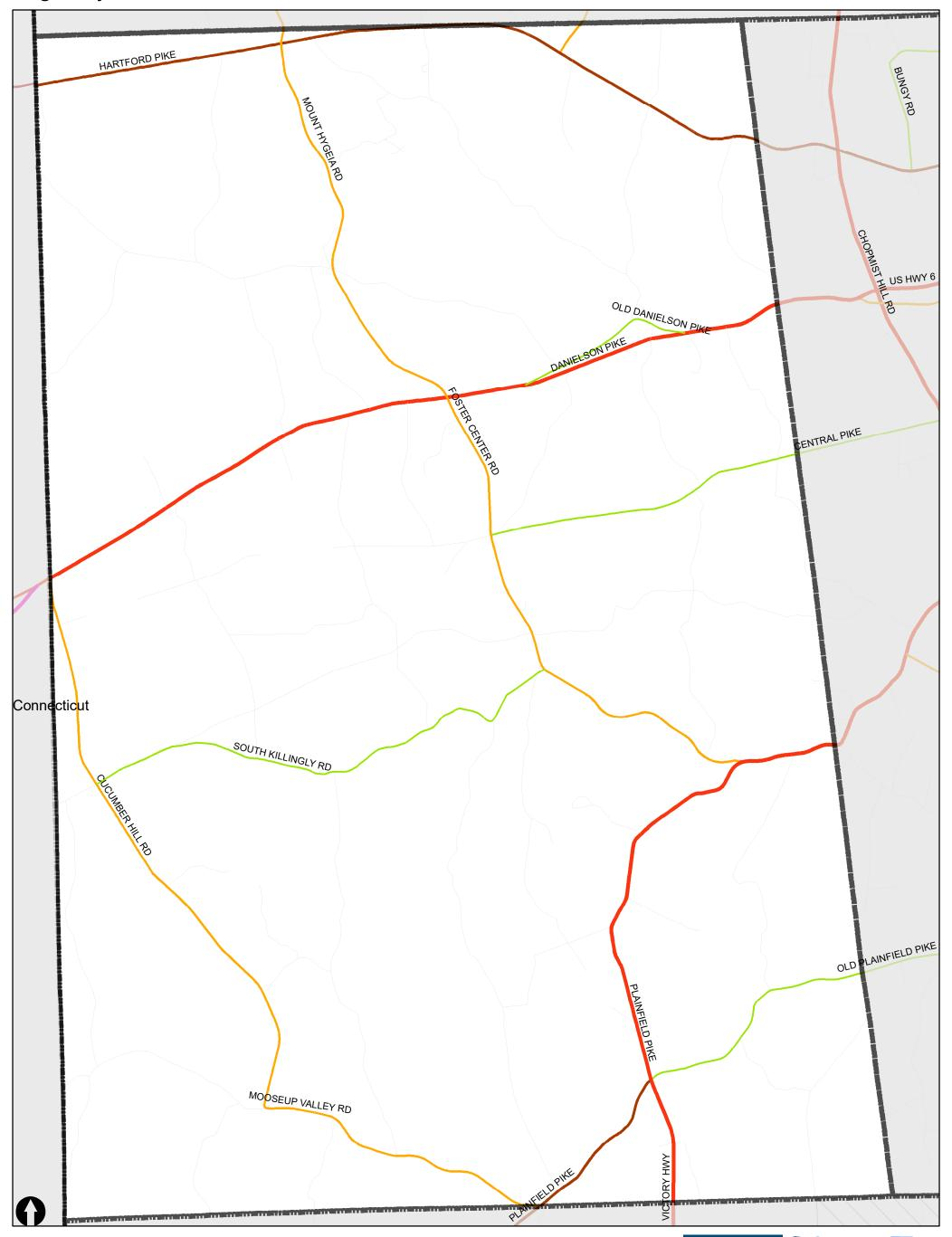
State of Rhode Island Highway Functional Classification

Town of Foster

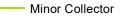
Date: 3/6/2019



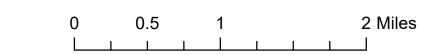
Legend



- 2013 Transportation Urban Area Boundary
- Principal Arterial
- Minor Arterial
- Major Collector



Local



RI Division of Statewide Planning

This map is not the product of a Professional Land Survey. It was created by RI Statewide Planning Program for general reference, informational, planning and guidance use, and is not a legally authoritative source as to location of natural or manmade features. Proper interpretation of this map may require the assistance of appropriate professional services. RI Statewide Planning Program makes no warranty, express or implied, related to the spatial accuracy, reliability, completeness, or currentness of this map.